



# WELCOME Hunston Annual Parish Meeting

Introductions: Parish Council, District Council, County Council

Displays by the planners for the Church Commissioners Land, Reedbridge Farm and Farmfield Nurseries

Joan Foster - Chair Hunston Parish Council



#### Background:

- 23 July 2018: Chichester District Council (CDC) told Hunston and North Mundham Parish Councils jointly allocated 250 new houses. The split was up to us
- Hunston and North Mundham decided to produce their own Neighbourhood Plans, how many houses and where?
- August 2018 The Housing and Economic Land Availability Assessment (HELAA) indicated up to 176 houses to Hunston and 375 to North Mundham on current land availability
- **30 October 2018:** CDC told Hunston and Mundham that the allocation was to be: 200 houses to Hunston and 50 to Mundham



#### Summary: July 2018: August 20

July 2018:	250 houses, split up to Hunston and Mundham	
August 2018:	Recommended allocation (HELAA) by CDC:	
	Hunston:	176
	Mundham:	375
October 2018:	Told by CDC	
	Hunston:	200 (increase housing 35%)
	Mundham:	50

Reason given: The Church Commissioners have made more land available in Hunston.



What happened next:

We held a Public Meeting on 28 Nov 2018. 124 people attended!

**Choice 1:** No houses, do nothing except object = costly and futile due to CDC local plan and Government National Plan.

**Choice 2:** Prepare a Neighbourhood Plan for 200 houses, saying where we want them and what we want for Hunston

We agreed Choice 2



#### Chichester Draft Local Plan Review 2016 – 2035:

#### Public Consultation, January 2019:

- We worked very hard to help all those in the village to comment on the Local Plan, online and on paper
- We know there were a large number of responses from Hunston thank you all who did

#### We all objected to 200 more houses in Hunston



#### What we've done so far:

- After the Public Meeting on 28 November 2019
- We agreed we would write a Neighbourhood Plan
- We formed working groups, which have met regularly since then
- Writing up how the village works now
- What is good and what could be better



- We hired a consultant to help us Maureen Chaffe
- We sent out a "Call for Sites"
- Six landowners came back to ask to be considered
- One did not go forward Langmead's field south of the Recreation Ground – as it is in Flood Zones 2 and 3
- Five others have been visited by Joan Foster and Jane Reeve to:
  - Meet the landowners
  - Identify any ditches, trees, hedgerows etc. to be kept



- Chichester District Council (CDC) told us The Plan had to be at draft stage by June 2019
- Natural England, concerned that more houses could mean more nitrates in Pagham Harbour, told CDC to do more work on the Plan
- So date for us to be at draft stage has slipped to November 2019
- Gives us a bit more time

#### AND

 Chichester District Council is now under No Overall Control – they might change the Plan



- Here today to tell you what the choices are
- What are the implications for the village
- To make the choice we have written a questionnaire
- It is online and opens tomorrow till 14 June
- Or on paper
- We have tried to visit every house to ask if you want a paper copy
- We will call again to help you fill it in, if you want
- Paper copies can be returned to the paper shop



The Neighbourhood Plan is our vision for Hunston in 20 years time Started with: "You have to have 200 houses"

Is easy to be negative, we don't want change

#### BUT

Chance to be positive, think about what could be really good for the village

What can we get for the village and how to build something special



# HOWEVER....



- No parish on the Manhood Peninsula wants more houses
- Joan Foster has brought all eleven parishes together to form the:

# Manhood Parishes Action Group (MPAG)

- Have written a joint letter to Gillian Keegan MP no housing until improved infrastructure and there is a Northern Bypass for the A27
- It is Conservative Policy to build more houses therefore want her to challenge this to protect the Peninsula and help us



#### Manhood Parishes Action Group (MPAG) plans:

- A media campaign
- Appoint a planning consultant to review the Local Plan to see if it can be challenged in planning terms
- Pressure the new Chichester District Council (No overall control) to change the Plan
- If the Plan is approved by CDC, to crowdfund to appoint a barrister to contest it at Government Level



#### It seems ridiculous:

With one hand we are opposing any new houses

With the other we are writing a Neighbourhood Plan for 200 houses

#### It is a mad world!

**BUT** a neighbourhood Plan is about more than houses It's about what Hunston needs for the future



A Neighbourhood Plan is about our vision for Hunston in five, ten, twenty years time

#### **Our Vision:**

- Keep Hunston's rural nature, with low impact development
- Conserve the local environment
- Aim for improved infrastructure to reduce the traffic problems

The following are the working groups ideas – we need yours as well – what haven't we thought of, left out?

Questionnaire is the way to tell us



#### **Core Objectives – Getting Around:**

- To improve pavements and cyclepaths
- Cycleways to link to Mundham, Sidlesham and the A27
- More pedestrian crossings

#### **Core Objectives – Environment:**

- Keep open spaces, protect sensitive areas (Hunston Copse)
- Conserve existing environment and limit pollution
- Enhance existing wildlife corridors and bio-diversity



#### **Core Objectives – Community:**

- Build an Eco Community Centre with better facilities including a medical room
- Keep the Village Post Office, Shop and Pub
- Improve the playground
- Better opportunities for youth activities
- Effective local support for the elderly



#### **Core Objectives – Business:**

- Ensure all current businesses are retained and supported
- Support farmers and encourage sensitive use of tractors driving through the village
- Improve parking by the shops. Move the South bound bus stop outside Kirklands 10 metres south – additional layby and bus pull in (depending on utilities underground)
- Support and promote communications infrastructure improvements



#### **Core Objectives – Housing:**

- Ensure all new houses are eco-built
- Provide affordable housing with a diverse housing mix
- Provide bungalows and low level housing to mitigate effect on existing houses and views
- Restrict all new housing to no more than two storeys



# 200 new houses – where should they go and what could it mean?

We should get £378,000 to invest in the village (only if we build 200 houses and not necessarily in one lump sum) BUT if we do, what should we spend it on?



We could **POSSIBLY** spend £378,000 on a new Eco-Community Centre:

- A Medical Room equipped for doctors, nurses, dentists (if we can get them)
- A small café for residents to use
- A meeting room
- A function room (hall)
- Sports Changing Rooms
- Community Club
- A small business hub

#### NOT DECIDED, MIGHT NOT HAPPEN, AN IDEA TO WORK ON



If we built a new Eco Community Centre:

- We could explore building it on the Recreation Ground
- Move the children's playground to the back of the ground (away from the traffic)
- Build a car park where the children's playground is now
- We could knock down the existing village hall
- And perhaps build flats at affordable rents



We could spend the money on:

- Better pavements (not easy, but can try)
- Better parking
- Better traffic calming gates at entry to village, Speed Indicator Devices (SIDs)
- Better activities for young people (in new Eco Community Centre)



Cycle paths:

- Wherever the houses are built, cycle paths and footpaths will be included.
- The Greenway group are already working on a cycle path from Selsey to the A27 (Whyke Road Roundabout) WSCC will fund that



# Most people don't want any more houses until the roads and services are sorted

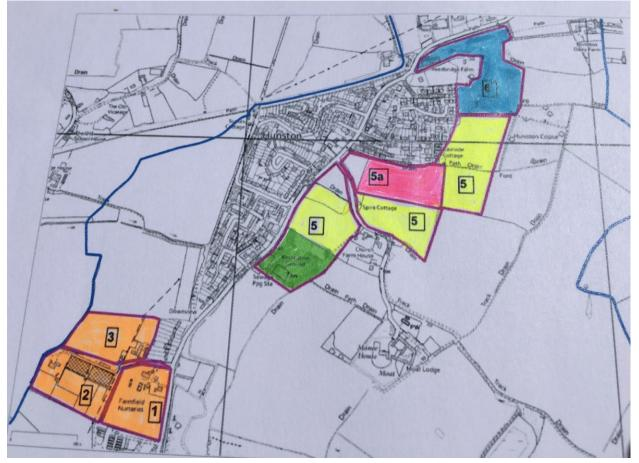
AND 200 more houses means winners and losers If the new houses are near you – you might not want them BUT, if you don't have them – somebody else will! The traffic issues will affect us all



#### **BUT More houses might also:**

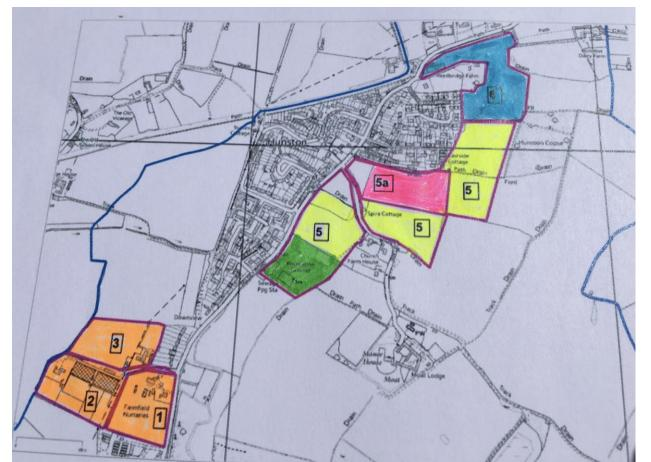
- Help the shops survive
- Help the pub survive
- Help us get a GP or nurse to come to Hunston one day a week
- Boost church attendance and help St Leodegar's survive





- The map shows the **land** on each site.
- Any new houses will **NOT** come to the edges.
- There will be green spaces
- Green is the Recreation Ground





#### **CHOICE 1:**

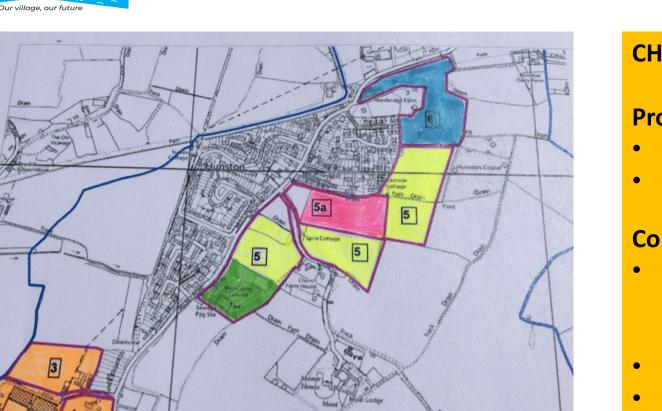
Sites 1, 2 and 3 = 200 houses

Site 1 – Farmfield Nurseries would like to build sheltered housing for people with autism and dementia

Site 2 – Ridgeway Nursery would build houses

Site 3 – Hunston Village Diary would build houses





#### **CHOICE 1:**

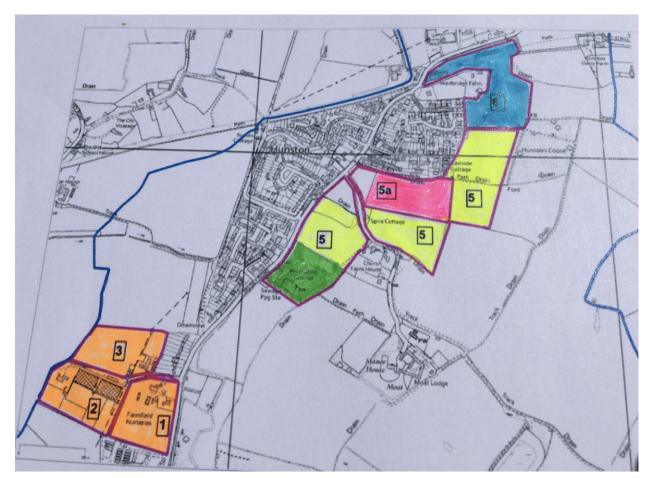
#### **Pros:**

- At the bottom of the village
- Less change to centre of village

#### Cons:

- Close to residents in Oakview, Tramway Close, Main Road up to High Bank, Tennessee Farm
- More traffic through village
- Takes agricultural/horticultural land





#### **Site 5a – 95 houses** Church Commissioners

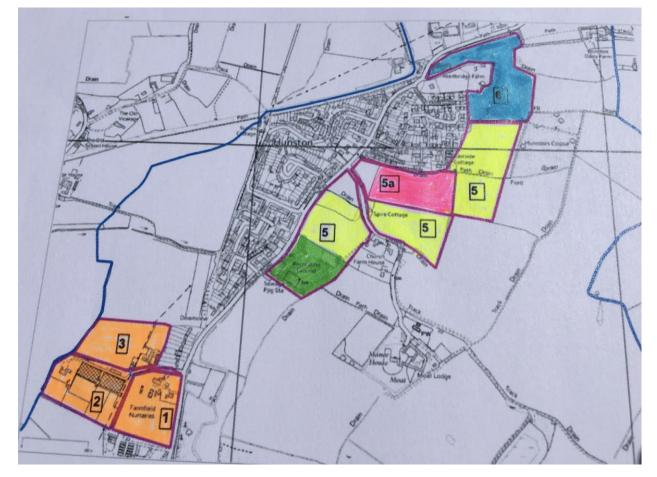
#### **Pros:**

- Away from Main Road
- Less close to Hunston Copse Cons:
- Alongside Meadow Close and Church Lane
- Takes agricultural land
- Creep to all Church Commissioners land being developed
- Traffic through village



The map shows the land on each site. Any building will **NOT** come to the edges. There will be green spaces - see the plans

# Hunston's Choices



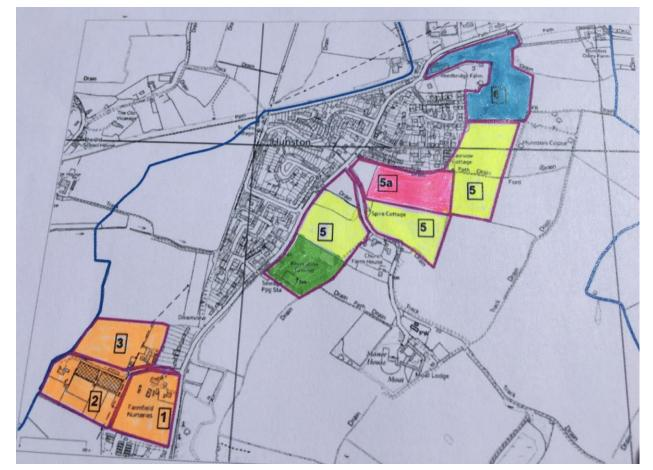
#### CHOICE 2:

Sites 5 and 5a = up to 240 houses Church Commissioners

#### **Pros:**

- We could possibly build an Eco Community Centre on their site
- We could have a Nature Reserve (around the pond opposite Spire Cottage)
- Could have parking along the Main Road
- Gives the village a strong centre



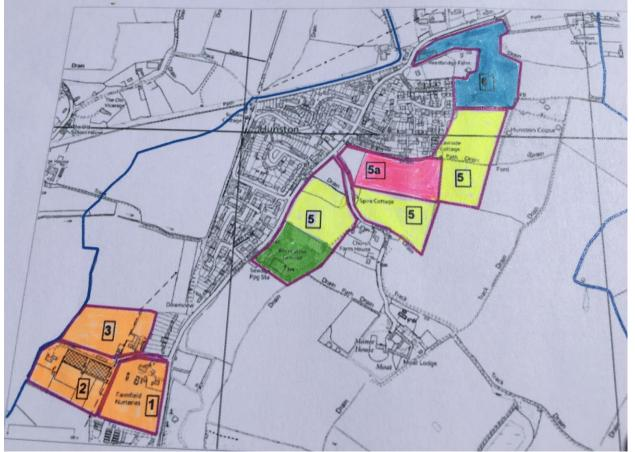


#### CHOICE 2:

#### Cons:

- Near conservation area from Spire Cottage to Church
- Alongside Meadow Close, Church Lane, Southover Way
- Takes agricultural land
- Close to Hunston Copse (Ancient Woodland)
- Runoff could cause flooding in Church Lane
- More traffic through village





#### **SITE 6:**

Reedbridge Farm - 95 houses

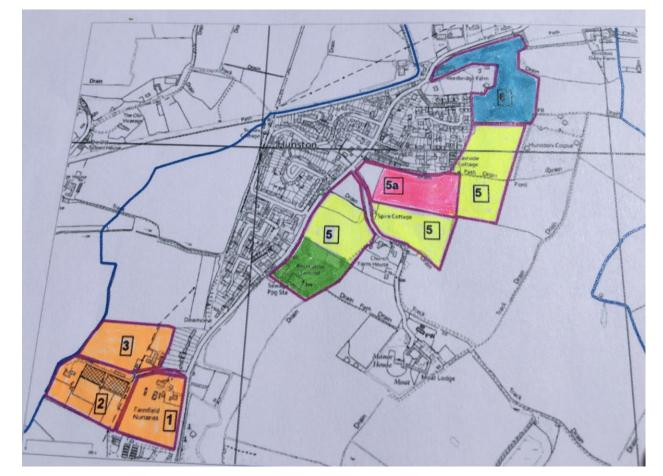
#### **Pros:**

• Less traffic through village

#### Cons:

- Takes agricultural land
- Creep to North Mundham
- Close to Foxbridge, Lowlands, Hunters Lodge, Hunston Villas





#### Choice 3: Pick and Mix – to reach 200

Site 1: Farmfield Nurseries – 50 houses

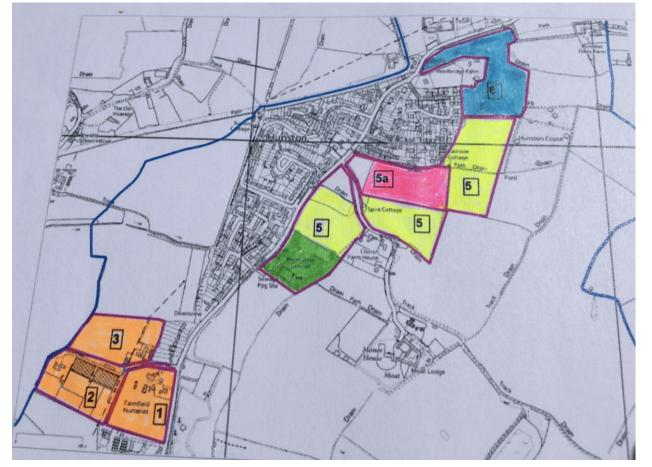
Site 2: Ridgeway Nursery – 50 houses

Site 3: Hunston Village Diary – 80 houses

Site 5a: Church Commissioners – 90 houses

Site 6: Reedbridge Farm – 95 houses





Things to think about:

- Choices 1 (sites 1, 2, 3) and 3 (Pick and Mix) would make the village longer and more spread out
- Choice 2 would make the village rounder and give it a centre
- Pick and Mix of Site 6 and some of Site 5 – access through Site 6, not Church Lane

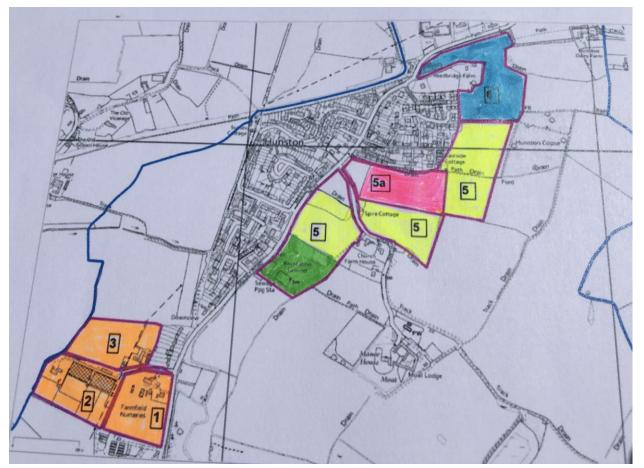




Chichester District Council support Sites 5, 5a and 6

It does not support Sites 1, 2 and 3

Therefore we have to show why we don't want sites 5, 5a and 6



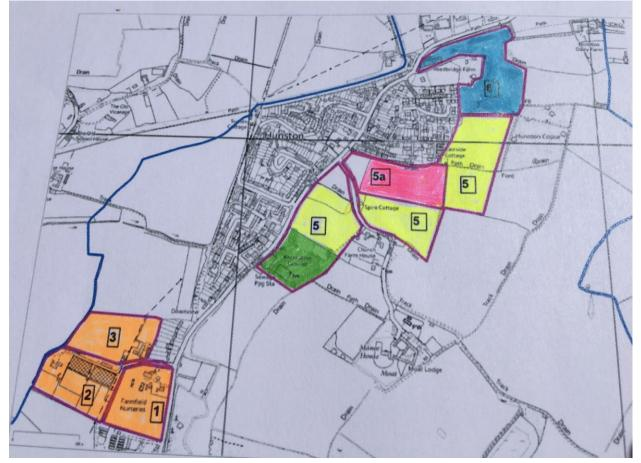


If we go for Choices 1 or 3, we might get Choice 2 as well. As CDC want Site 5 or Site 6

#### 400 houses!

If not straight away – could be when the Plan is reviewed in 5 years time





#### Whichever Choice we make:

- Would work closely with developer
- Aim to agree the sort of housing we want:
- Eco Build
- Suitable for the elderly
- First time buyers
- Create something special



#### To summarise:

- The online questionnaire will open tomorrow: <u>www.surveymonkey/r/hunstonpc</u>
- Paper questionnaires are being delivered
- Questionnaire ends on 14 June
- Drop in sessions in the Annexe (behind the village hall) on:
- May 24, 25, 29, 31 and 1 June at 09.30 11.00
- Analysis and Draft Plan written by early September
- Six weeks consultation and then submitted to CDC by 1 Nov 2019



#### **Next Steps:**

- Analyse the results of the questionnaire
- Write the draft plan
- Hold public meeting to present the draft plan in early September
- Have six weeks consultation on the plan
- Revise plan after consultation
- Submit revised draft plan to Chichester District Council by 1 Nov 2019



# **ANY QUESTIONS?**